

# Henza Site Plan and Plat Neighborhood Participation Report October 13, 2021, at 6:30 PM

### Dates and location of meeting

Meeting was held on October 13, 2021, at 6:30 PM. Due to closure of public meeting rooms as a protection against the COVID19 virus, the meeting format was modified by the city to the attend virtually via an online platform as well as phone participation, The meeting format was initiated by the City utilizing Zoom meetings organized and controlled by the City of Oakland Park.

### Copies of content shown at meeting

KEITH prepared a PowerPoint presentation that was shown on Zoom (Attached). The presentation highlighted the property and described the site plan and plat. The plans presented identified 4 proposed single-family homes with a plat layout, proposed site plan and landscape plan as well as conceptual architectural elevations.

List of individuals and Homeowner Associations contacted and invited A list was prepared by the City of Oakland Park of individuals and Associations to be invited to the meeting. The list is attached. The applicant individually phoned provided contacts as to the meeting and emailed each person on the city list with information on how to participate in the meeting.

#### Meeting sign in sheet

Since this was an online meeting there was no formal sign-in sheet. Other than staff and KEITH representatives only one person attended, and her name was Doris Giles. A screen shot of participants has been attached.

#### Summary of concerns and issues

Ms. Giles was the only resident in attendance and was supportive of the single-family homes being proposed.

www.KEITHteam.com

## Henza Developers Oakland Park Single-Family Lots

Neighborhood Outreach Meeting October 2021



### **Project Location**







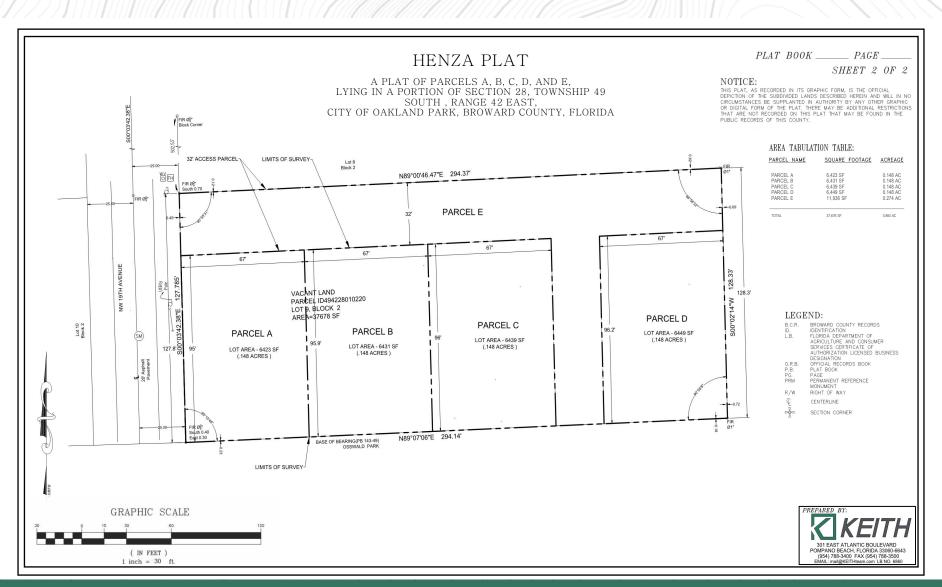
### Today's Request

- Subdivision for Plat
- Site Plan Approval for 4 Single-Family Lots



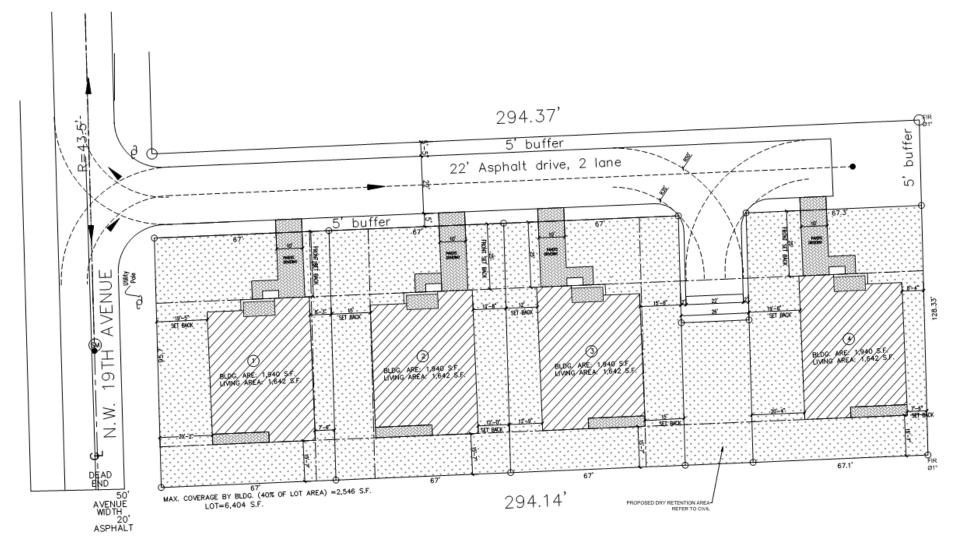


### Plat





### Conceptual Site Plan



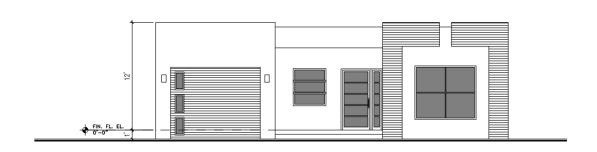


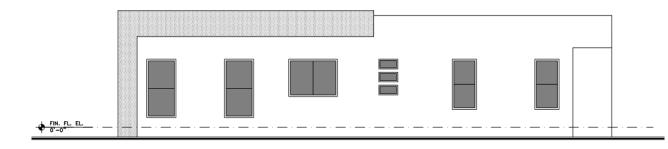
### Illustrative Site Plan





### Conceptual Building Elevations

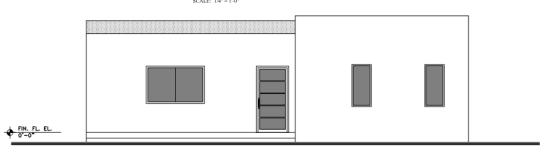




#### PROPOSED NORTH ELEVATION




### PROPOSED WEST ELEVATION SCALE: 1/4"= 1'-0"

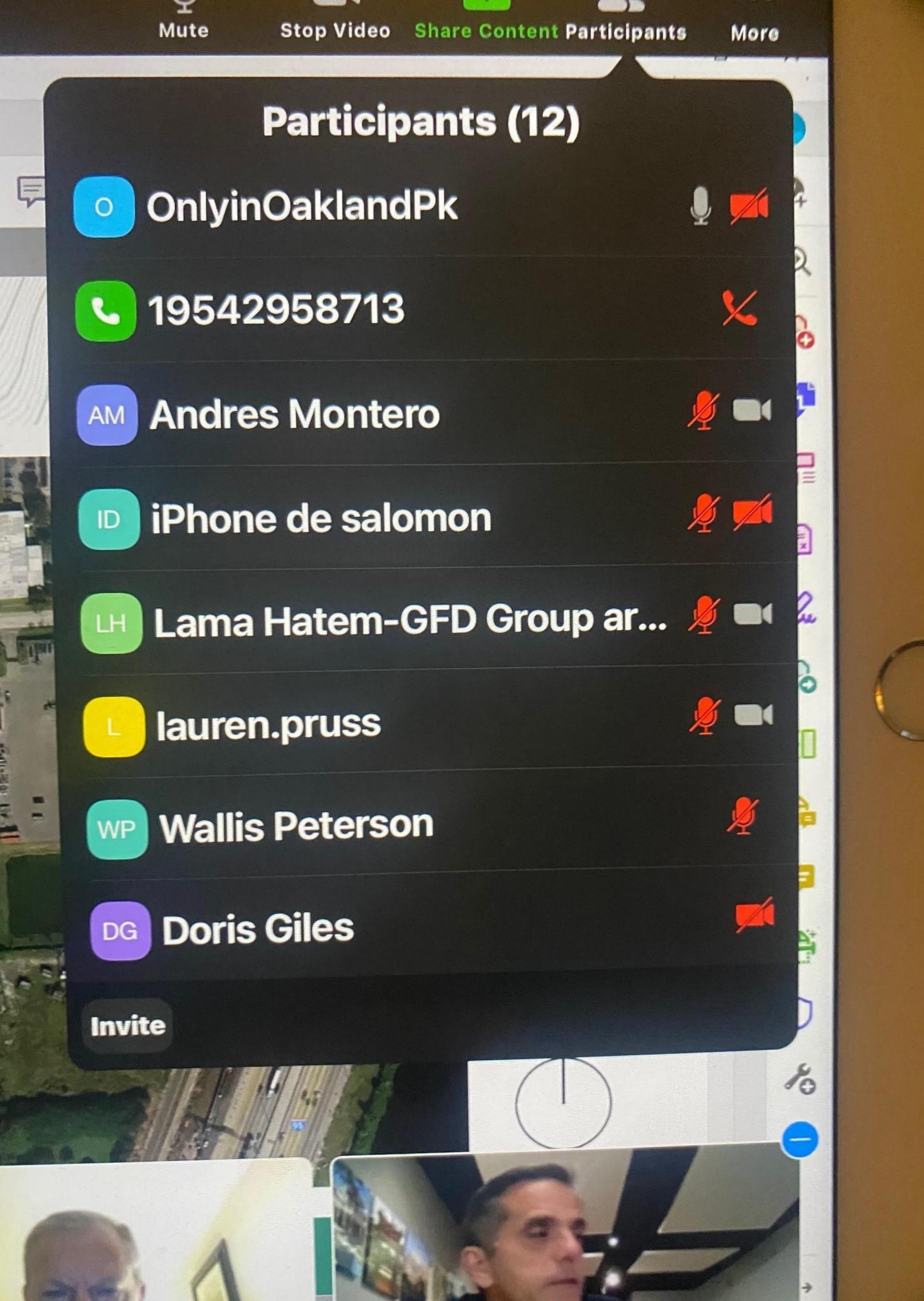


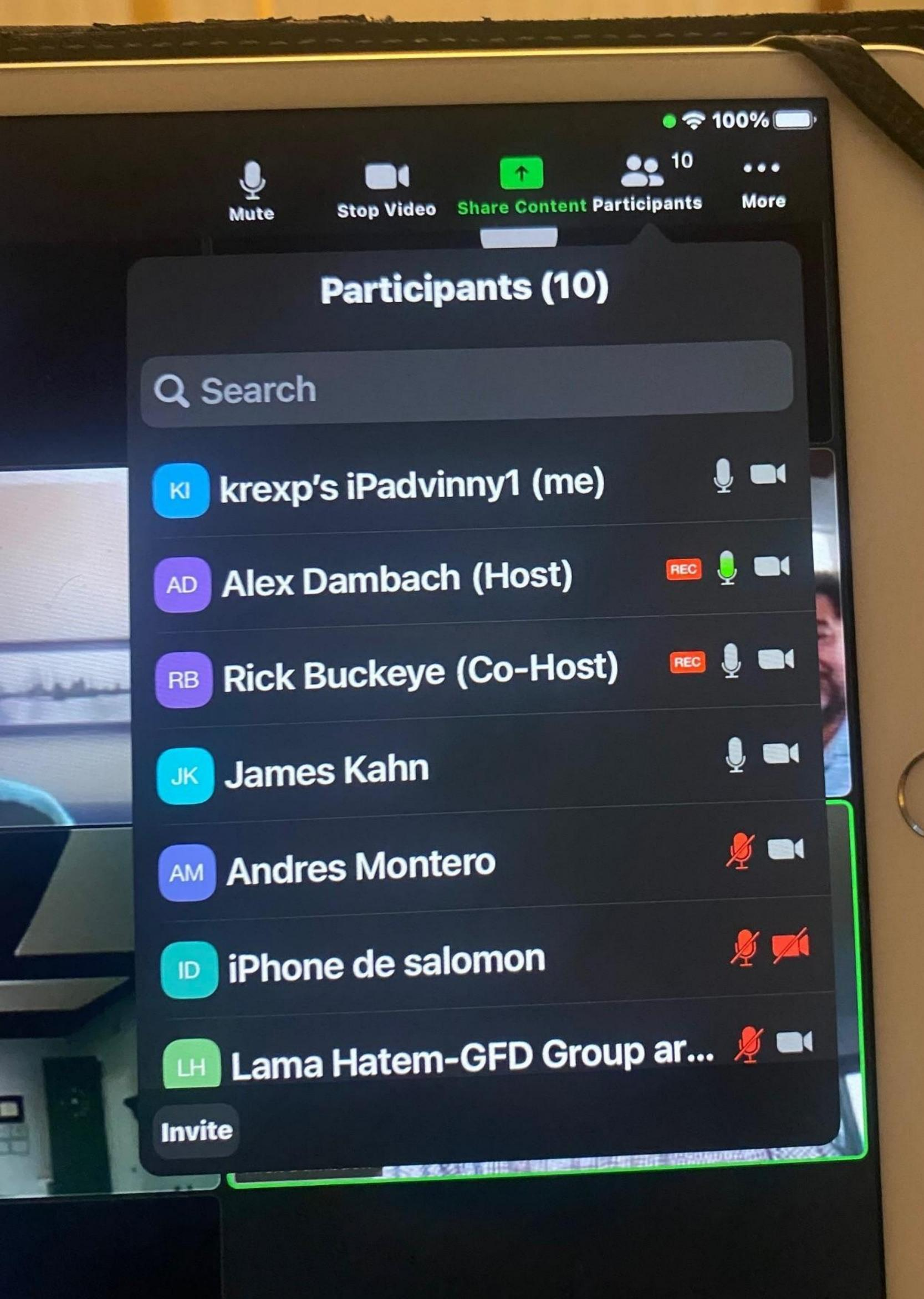
PROPOSED SOUTH ELEVATION
SCALE: 1/4" = 1'-0"

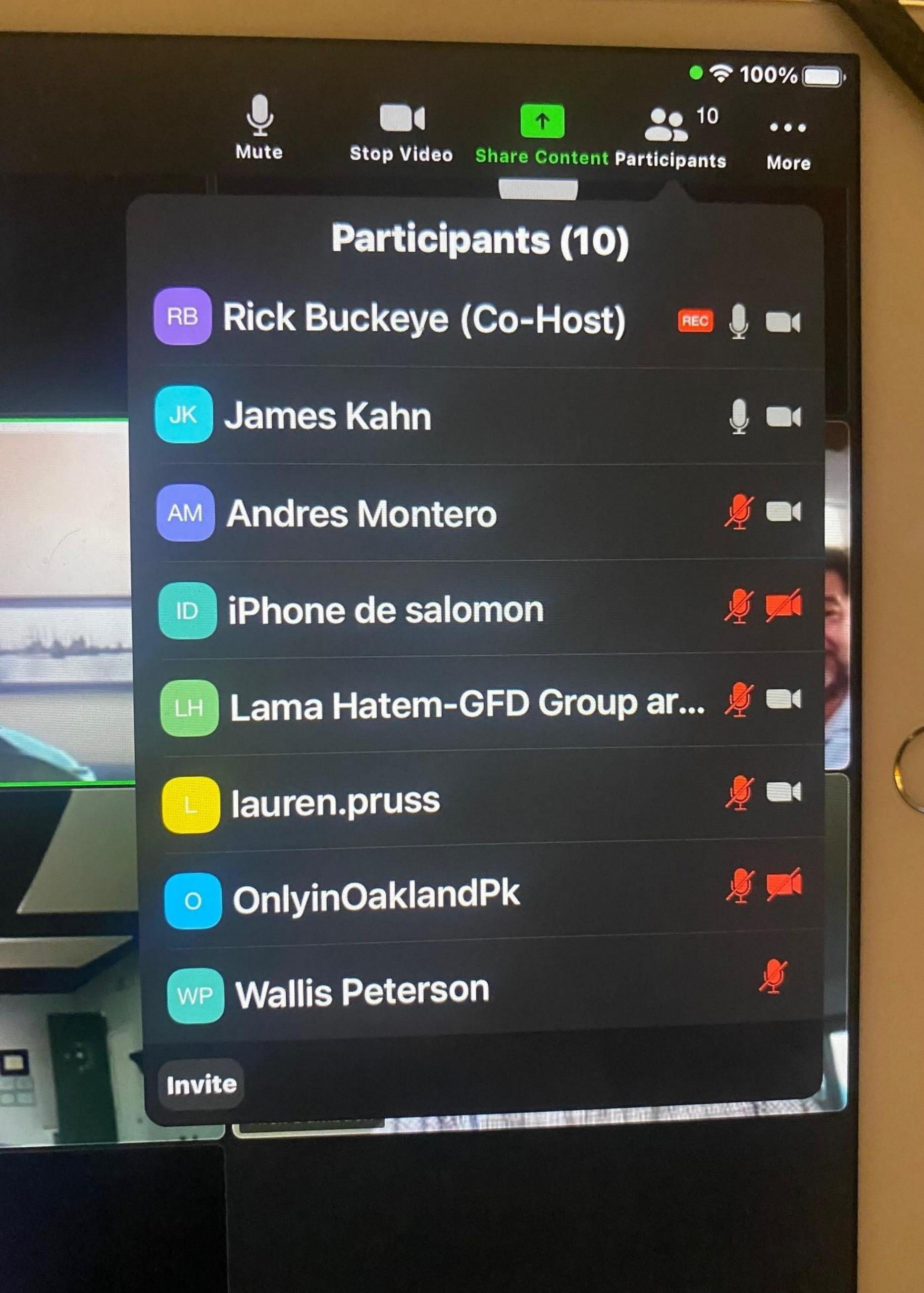
PROPOSED EAST ELEVATION











#### Neighborhood Participation Meeting Program Affidavits of Compliance

I certify that: James Kahn

The Report on Neighborhood Participation Meeting Program submitted herewith is complete and accurate. I understand that I am solely responsible for the accuracy and completeness of this report and that any errors and/or omissions may result in the rejection of my Development Permit Application on grounds that it is incomplete or not accurate.

Complete Affidavits (A) or (B) depending on your circumstances:

#### Affidavit A

(A) Homeowners Association, Individual, or Executive Officer Meeting Verification & Signatures to Confirm Meeting (must attach sign-in sheet as verification):
Meeting Date: October 13, 2021 Time: 6:30 PM  Location: zoom meeting due to covid
Applicant/Property Owner-Signature(s):  James Kahn Statistical Applicant (S):
Print Name(s): James Kahn
STATE OF LORIDA) COUNTY OF BROWARD)  I hereby certify that on this day before me, an officer duly qualified to take acknowledgements, personally
appeared
**Meeting Verification & Sign-In sheet form must be attached.
Michael J Vonder Meulen My Commission GG 238459 Expires 11/02/2022